#### Percy Pig April Table Top Rally



April 2020

#### **Beginner Route Card**

	Section 1	
1S GS0237	CRO	1F GS0442

Via the following in order junction instructions

SO	SO	TL	TL	TR	TR	TR
so	TL	TL	so	TL	so	so

1S @ 02950 37275 - white lay-by exit – depart NE 1F @ SH13 in GS0442 approach S

П	
ш	0.1111
ш	8 Miles
ш	



#### Percy Pig April Table Top Rally



April 2020

	Section 1 Route Checks
1	Does the route pass over a Milepost?
2	Does the route pass a Cemetery?
3	Does the route pass over SH53?
4	Does the route pass over the letter h?
5	Does the route pass through a Green Circle?
6	Does the route TR at an OOYY crossroads?
7	Does the route TR at an OOyy crossroads?
8	Does the route cross GL03 two times?
9	Does the route cross GL40 three times?
10	Does the route pass within 100m of a PoW with a tower?

# CAR CLUB OF NORFO

#### Sporting Car Club of Norfolk

#### Percy Pig April Table Top Rally



April 2020

#### **Beginner Route Card**

	Section 2	
2S GS0543	CRO	2F GS0543

Via the following in order junction instructions

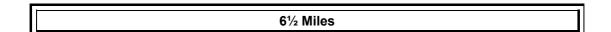
YyYy yyy yOyO ORyR RyR

RyyyR RRy yyyy yRR RYR RRy

2S @ SH13 in GS0442 depart N 2F @ y in GS0543 approach N


Did you remember the NTR rule?

Hint: Approach on the first colour and depart on the last colour in the string





#### Percy Pig April Table Top Rally



April 2020

	Section 2 Route Checks
1	Does the route pass the entrance to Parking?
2	Does the route pass within 200m of a Nature reserve?
3	Does the route pass over SH23?
4	Does the route pass within 500m of a Camp site?
5	Does the route pass through more than six Green Circles?
6	Does the route TR at a yyyy crossroads?
7	Does the route TL at a yyyy crossroads?
8	Does the route cross GL03 four times?
9	Does the route cross GL44 four times?
10	Does the route pass within 100m of a PoW with a tower?

# CAR CLIB OF NORFOLK

## Sporting Car Club of Norfolk

#### Percy Pig April Table Top Rally



April 2020

#### Beginner Route Card

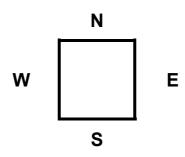
	Section 3	
3S GS0543	CRO	3F GS0840

Via the following in order GS departs

S	E	S	E	N	W	E
N	S	E	E	W	S	S

3S @ y in GS0543 approach depart S 3F @ SH48 in GS0840 approach NE

Hint:



/ Milles
----------



#### Percy Pig April Table Top Rally



April 2020

	Section 3 Route Checks
1	Does the route use the A149?
2	Does the route pass the entrance to a Hall?
3	Does the route pass through four yyy junctions?
4	Does the route pass within 50m of a Public phone?
5	Does the route pass through five Green Circles?
6	Does the route TR at a yyyy crossroads?
7	Does the route TL at a yyyy crossroads?
8	Does the route cross GL07 three times?
9	Does the route cross GL42 three times?
10	Does the route pass within 200m of a PoW with a tower?

# CAR CLUB OF NORFO

## Sporting Car Club of Norfolk

#### Percy Pig April Table Top Rally



April 2020

#### Beginner Route Card


			Sect	ion 4				
48	GS0840		С	RO		4F GS0	935	
Via the fo	llowing in	order GL						
40	09	10	11	12	39	13	38	
37	13	37	12	37	11	36	10	

4S @ SH48 in GS0840 depart SSW 4F @ SH84 in GS0935 approach N

9¾ Miles



#### Percy Pig April Table Top Rally



April 2020

	Section 4 Route Checks
1	Does the route pass under a Footbridge?
2	Does the route pass over a Milestone?
3	Does the route pass within 200m of a Mast?
4	Does the route pass a Solar Farm?
5	Does the route pass through nine Green Circles?
6	Does the route pass a Cemetery?
7	Does the route pass over SH68?
8	Does the route cross GL13 four times?
9	Does the route cross GL37 three times?
10	Does the route pass within 200m of two PoW with a tower?

# CAR CLUB OF NORFO

## Sporting Car Club of Norfolk

#### Percy Pig April Table Top Rally



April 2020

#### **Beginner Route Card**

	Section 5	
5S GS0935	CRO	5F GS0237

Via the following in order SH

NNE57 27 36N 53SW 74 67

5S @ SH84 in GS0935 depart S

5F @ 02875 37300 approach SW - white lay-by - CRO apart from last 100m

11½ Miles



#### Percy Pig April Table Top Rally



April 2020

Section 5 Route Checks		
1	Does the route pass over two Milestones?	
2	Does the route pass under a Dismantled Railway Bridge?	
3	Does the route pass the entrance to Lowes Fm?	
4	Does the route pass within 100m of a Public phone?	
5	Does the route pass within 100m of a PoW without tower or spire?	
6	Does the route join the B1110 two times?	
7	Does the route pass within 200m of a National Trust site?	
8	Does the route cross GL02 two times?	
9	Does the route cross GL35 six times?	
10	Does the route pass within 200m of five PoW with a tower?	