Percy Pig April Table Top Rally



April 2020

Expert Route Card

	Section 1							
1S GS0337			WUW		1F			Ī
Via – in d	order							
7xr	1xb	15xr	1xb	8xr	4xb	1xg	1xb	
1xa	3xb	6xa	1xb	1xa	3xr	1xb	1xa	

1S @ 03100 37300 - yGG – depart NE 1F @ last instruction


For this section do not cross Grid Line 37

One hint available for this section

ı	
	402/ 1411
	16% Miles
	10/4 1111100



Percy Pig April Table Top Rally



April 2020

Section 1 Route Checks				
1	Highest SH			
2	Lowest SH			
3	Number of times the route runs along or crosses the B1156			
4	PoW with Tower within 200m			
5	Does the route pass the entrance to Parking?			
6	GL03			
7	GL42			
8	Phone within 100m			
9	Does the route pass within 200m of a Nature Reserve?			
10	GS containing 1F			



Percy Pig April Table Top Rally

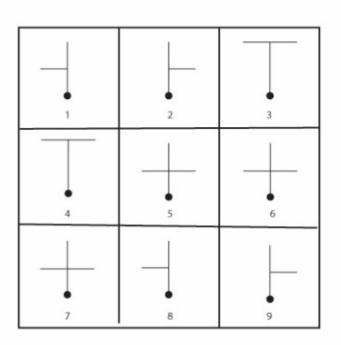


April 2020

Expert Route Card

Section 2												
	2S G	S0543				CRO	ı			2	:F	
Via –	in orde	er										
3	2	9	8	5	4	5	9	1	3	1	9	2
9	8	7	9	8	7	2	8	7	4	1	7	5

Key



2S @ y in GS0543 2F @ last instruction


For this section use no more than 250m of A road

No hints available for this section

14¾ Miles



Percy Pig April Table Top Rally



April 2020

	Section 2 Route Checks				
1	Phone within 100m				
2	Highest SH				
3	Lowest SH				
4	Number of times the route runs along or crosses the A148				
5	Bridge over				
6	GL09				
7	GL42				
8	Green Circle				
9	PoW with Tower within 200m				
10	PoW without Tower or Spire within 100m				



Percy Pig April Table Top Rally

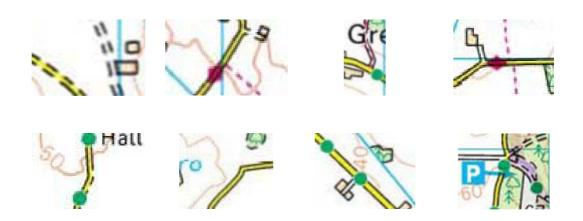


April 2020

Expert Route Card

Section 3					
3S GS1640	CRO	3F GS1637			

Via the following - not in order



3S @ 16275 40975 - white lay-by exit – depart E 3F @ SH58 in GS1637

No hints available for this section

11¾ Miles



Percy Pig April Table Top Rally



April 2020

Expert Route Card

Section 3 Route Checks				
1	Phone within 100m			
2	Highest SH			
3	Lowest SH			
4	6 th SH			
5	Green Circle			
6	GL18			
7	GL38			
8	Red Diamond			
9	PoW with Tower within 200m			
10	PoW without Tower or Spire within 100m			

Clarification:

SH57 in GS1838 assume that there is a spot under the Red Diamond

Clarification:

Do not include the PoW with Tower in GS1637 in any Route Check answer for this section



Percy Pig April Table Top Rally

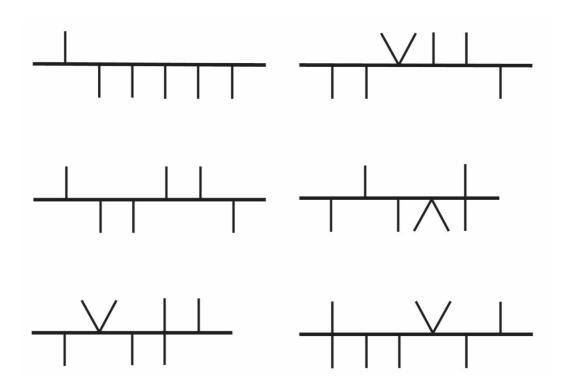


April 2020

Expert Route Card

Section 4					
4S GS2314	CRO	4F			

Via



4S @ SH58 in GS1637


4F @ first GL after last instruction

No hints available for this section

14 Miles
14 Miles



Percy Pig April Table Top Rally



April 2020

Section 4 Route Checks				
1	Phone within 100m			
2	Highest SH passed through			
3	Lowest SH passed through			
4	Does the route pass the entrance to Park Fm?			
5	3 rd SH			
6	Red Diamond			
7	Green Circle			
8	6 th SH			
9	PoW with Tower within 200m			
10	PoW without Tower or Spire within 100m			



Percy Pig April Table Top Rally



April 2020

Expert Route Card

Section 5					
5S GS1334	CRO	5F			

Via - these in order spot heights and no others - ENJOY

50 6F 41 75 4B 72 43 64 52 68 41 75 4C 61 43 6F 49 4C 75 57 48 6F 48 66 41 67

5S @ 13425 34775 - yYY


5F @ yGyG junction after last instruction

Two hints available for this section

31 Miles



Percy Pig April Table Top Rally



April 2020

Section 5 Route Checks	
1	Phone within 100m
2	GL12
3	Number of times the route runs along or crosses a Secondary road
4	Cemetery
5	PoW with Tower within 200m
6	Tower within 200m
7	MS
8	LETTER
9	Does the route pass through a Ford?
10	PoW without Tower or Spire within 100m