

#### Percy Pig April Table Top Rally




April 2020

#### **Novice Route Card**

	Section 1	
1S GS0237	CRO	1F GL

Via the following



- 1S @ 02950 37275 white lay-by exit depart NE
- 1F @ GL after last instruction

For this section do not cross GL36

Г	
ı	4-4/
ı	17½ Miles
ı	11.72.11.1100



## Percy Pig April Table Top Rally



April 2020

	Section 1 Route Checks		
1	Phone within 100m		
2	1 <sup>st</sup> SH		
3	Number of times the route runs along or crosses the B1156		
4	PoW with Tower within 200m		
5	Does the route pass the entrance to Parking?		
6	Highest SH		
7	Lowest SH		
8	Green Circle		
9	Does the route pass within 200m of a Nature Reserve?		
10	GL at 1F		

#### Percy Pig April Table Top Rally



April 2020

#### **Novice Route Card**

			,	Section 2	2			
2	S GS0543			CRO			2F GL	
Via the fo	ollowing							
1	2	2	3	2	1	3	3	3
1	1	3	2	1	1	3	1	3
2	2	1	2	3	2	2	1	

2S @ y in GS0543 2F @ last instruction

For this section avoid SH82


Key

Left Or Right

14 Miles



## Percy Pig April Table Top Rally



April 2020

	Section 2 Route Checks			
1	Phone within 100m			
2	3 <sup>rd</sup> SH			
3	Number of times the route runs along or crosses the A148			
4	PoW with Tower within 200m			
5	PoW without Tower or Spire within 100m			
6	Highest SH			
7	Lowest SH			
8	Green Circle			
9	Does the route pass the entrance to Warren Fm?			
10	GL at 2F			

# CAR CLUB OF NORR

## Sporting Car Club of Norfolk

#### Percy Pig April Table Top Rally



April 2020

#### **Novice Route Card**

				Sect	ion 3					
;	3S GS164	10		CI	RO		3	F GS163	7	
Via the	following	g								
2	2	2	3	4	4	4	2	2	4	
4	2	4	3	1	3	1	1	4	3	
1	4?	1?	3	2	1	3	3	4		

3S @ 16275 40975 - white lay-by exit – depart E

3F @ SH58

Clarification:

The instructions marked with a question mark are debatable

Key

#### **NEWS**

1	
	13¼ Miles



#### Percy Pig April Table Top Rally



April 2020

#### **Novice Route Card**

	Section 3 Route Checks		
1	Phones within 50m		
2	5 <sup>th</sup> SH		
3	Red Diamond		
4	PoW with Tower within 200m		
5	PoW without Tower or Spire within 100m		
6	Highest SH		
7	Lowest SH		
8	Green Circle		
9	Does the route pass an entrance to Manor Fm?		
10	Does the route pass the entrance to Thurgarton Old Hall?		

Clarification:

SH57 in GS1838 assume that there is a spot under the Red Diamond

Clarification:

Do not include the PoW with Tower in GS1637 in any Route Check answer for this section



#### Percy Pig April Table Top Rally

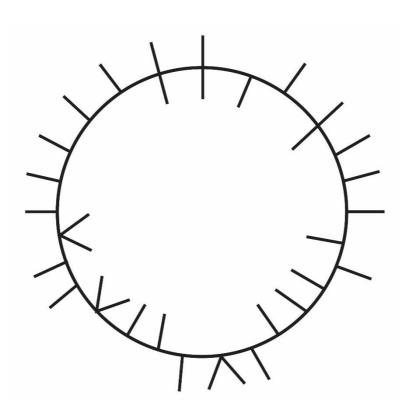


April 2020

#### **Novice Route Card**

	Section 4	
4S GS1637	CRO	4F GS1431

Via




4S @ SH58 in GS1637 depart S 4F @ SH25 in GS1431





## Percy Pig April Table Top Rally



April 2020

	Section 4 Route Checks			
1	Phone within 100m			
2	5 <sup>th</sup> SH			
3	Red Diamond			
4	PoW with Tower within 300m			
5	PoW without Tower or Spire within 100m			
6	Highest SH			
7	Lowest SH			
8	Green Circle			
9	2 <sup>nd</sup> SH			
10	Does the route pass an entrance to Park Fm?			



Percy Pig April Table Top Rally



April 2020

#### **Novice Route Card**

	Section 5	
5S GS1431	CRO	5F

Via the following in order and no others

62 0 3 9 9 5 22 30 9 1 39 7 5

5S @ SH25 in GS1431 depart WNW


5F @ yGyG junction after last instruction

For this section do not cross GL31

243/ Milos
2474 WITTES



## Percy Pig April Table Top Rally



April 2020

Section 5 Route Checks	
1	Phone within 100m
2	Does the route pass through a Ford?
3	Tower within 100m
4	PoW with Tower within 200m
5	PoW without Tower or Spire within 100m
6	Cemetery
7	Does the route pass an entrance to Parking?
8	Green Circle
9	Does the route pass Range Fm?
10	LETTER